DIU AS A REGION

Diu as an island of 40 sq km and hence has a limited geographic area for undertaking development. However, the economic linkages of Diu extends beyond its boundary. Therefore, the region, is not defined by its physical and administrative boundaries but by its functional linkages. The high degree of dependence of Diu with the surrounding region for its economy, health, education, transportation and physical infrastructure (such as water and power supply) extends its *sphere of influence* into a *functional region* which needs to be acknowledged and future plans need to be formulated accordingly. The major settlements having significant influence on Diu are the 3 tehsils in the southern part of Somnath-Gir district of Gujarat, namely *Veraval*, *Kodinar and Ling*. Establishment of the physical linkage by *Kodinar and Una*. Establishment of the physical linkage by the two bridges at Ghogla and Tad has further opened and enhanced the economic development.

Housing Demand Assessment Methodology

Development Option Of Vertical Component for Daman

In State Level Consultative Meeting , it has agreed by ULB to opt one vertical components

i.e Beneficiary Led Construction Validation of Beneficiary Development
Option of verticals Components Secondary Analysis

Primary Activity

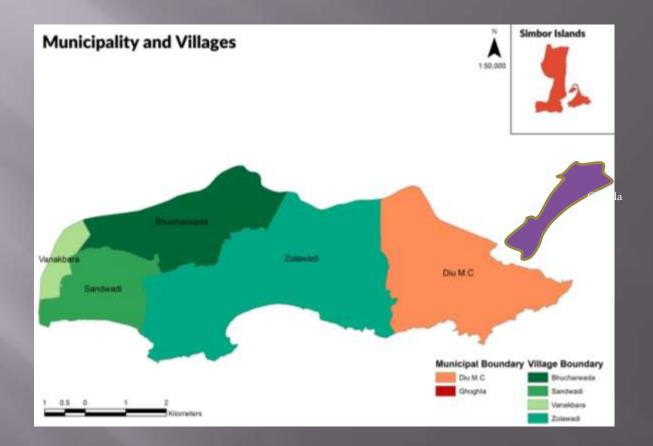
> Secondary Activity

Housing Shortage Validation of Beneficiary Details, Document, Duplication
Housing Demand

Estimated

Housing

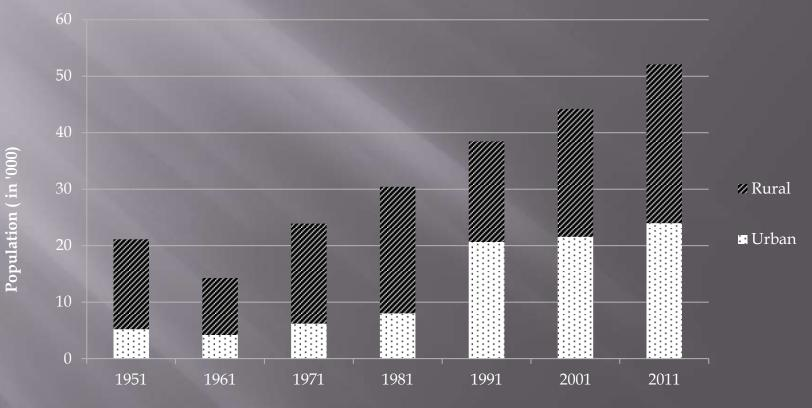
Demand



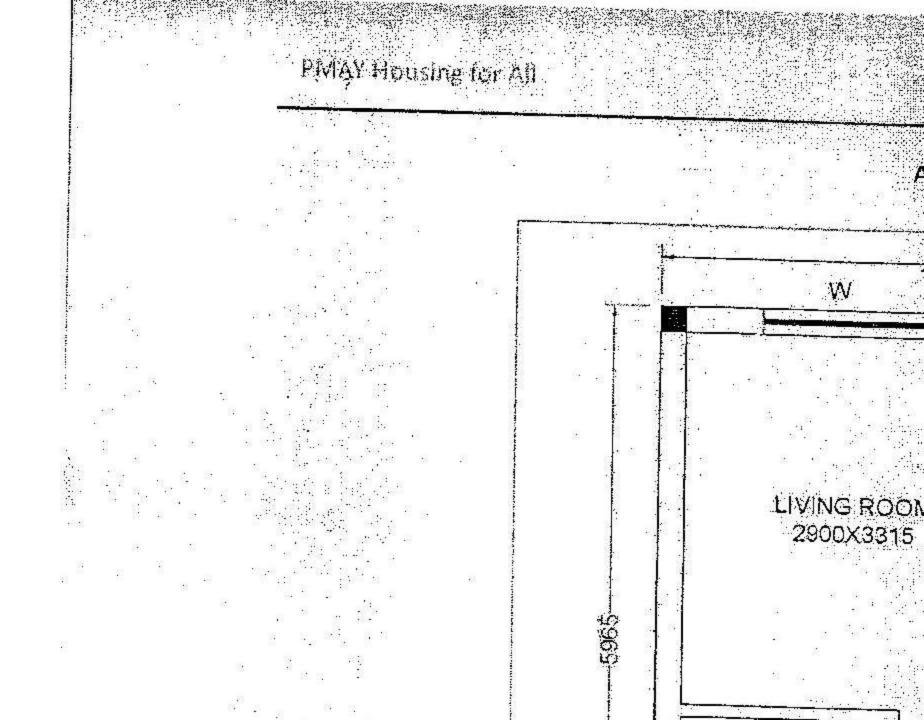
Population Profile

Name	Area (Sq.Km)	Population (Census 2011)
Diu Municipal Council	17.80	23991
Zolawadi	12.45	4427
Bucharwada	5.72	6188
Saudiwadi	2.94	7772
Vanakbara	1.09	9696
Total	40.00	52074

Population Distribution, Diu District, 1951-2011



Year



Cost Summary

- 1. State
- 2. City/Town

•

3. Project name:

Daman & Diu Diu Beneficiary Led Construc

PMAY (U) of Diu Town.

2 10 - 1220 - 123	Financial Project		
Total Project Cost			
Total Central Govt. share			
Total State Govt share			
Total beneficiary	own		

Project Details

States and a second second second

State	:	Daman & Diu
City/Town	:	Diu
Project name	:	Beneficiary Led Construe
		PMAY (U) of Diu Town.
	City/Town	

.).

Total plinth dwelling unit	area	of	the	35.94 Sqmt
Total carpet dwelling Unit	area	of	the	28.42 Sqmt

Release to B				
Relea tl benef	Monitoring /Action	Stages of implementation		
Mobil adva 1 instal	Based on 1st Geo-tagged report of the site of construction	On GoI Release of 2 0% (Rs 30000/- 1st installment of Central share)		
2 insta	Based on 2nd Geo-tagged report	Construction completed upto Plinth level		